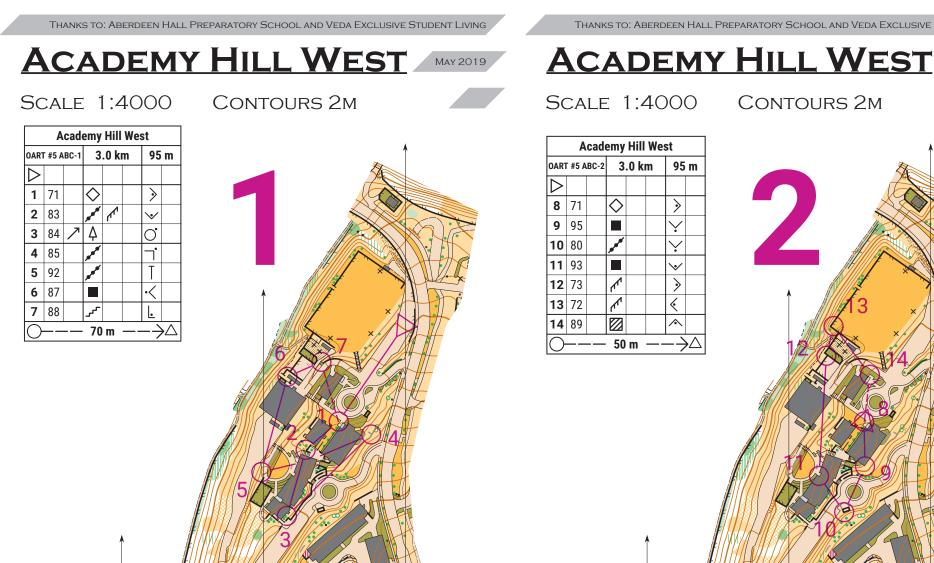
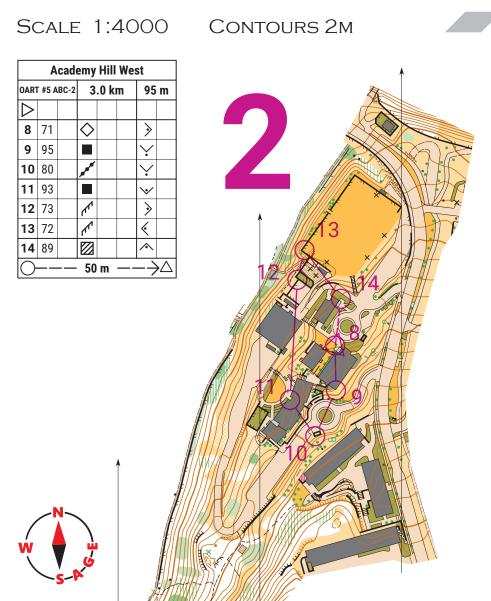
May 2019





Okanagan Adventure Running lournament MAPPING: DAVID BAKKER (2019)

## Okanagan Adventure Running lournament

CONTAINS INFORMATION LICENSED UNDER THE OPEN GOVERNMENT LICENCE - CITY OF KELOWNA

MAPPING: DAVID BAKKER (2019)

THANKS TO: ABERDEEN HALL PREPARATORY SCHOOL AND VEDA EXCLUSIVE STUDENT LIVING

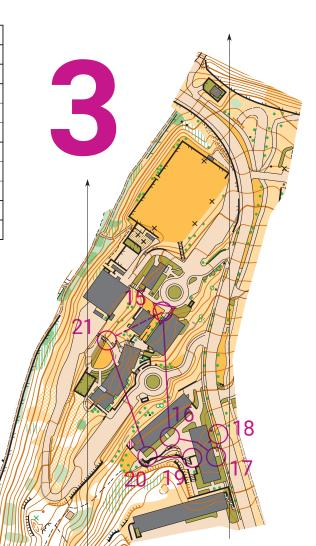


Scale 1:4000

CONTOURS 2M

	Α	cad	emy	Hill	We	st			
OART	OART #5 ABC-3			3.0 km			95 m		
$\triangleright$									
15	71		$\Diamond$			>			
16	81	7	ⓒ			$\mathbf{\mathbf{\dot{\cdot}}}$			
17	82					$\mathbf{\mathbf{\dot{\cdot}}}$			
18	94		Ą			O•			
19	75		<b>**</b>			•			
20	79		භ			$\mathbf{\mathbf{\dot{\cdot}}}$			
21	90		ۍ.			п			
$\bigcirc$			70	m		$\rightarrow$	≽∕		

MAPPING: DAVID BAKKER (2019)



Okanagan Adventure

Running Tournament



Scale 1:4000

CONTOURS 2M

	Α	cad	emy	Hill	We	st	
OART #5 ABC-4			3.0 km			95 m	
$\triangleright$	•						
22	71		$\Diamond$			>	
23	86		4				
24	76					$\wedge$	
25	77		r			Ŀ	
26	78		<b>*</b> *			—	
27	91		Ą			O.	
28	74		~			•	
$\overline{\bigcirc}$	$\overline{\langle}$		90	m			×C

Mapping: David Bakker (2019)

Okanagan Adventure Running Tournament

CONTAINS INFORMATION LICENSED UNDER THE OPEN GOVERNMENT LICENCE - CITY OF KELOWNA

**CONTOURS 2M** 

95 m

>

Ý

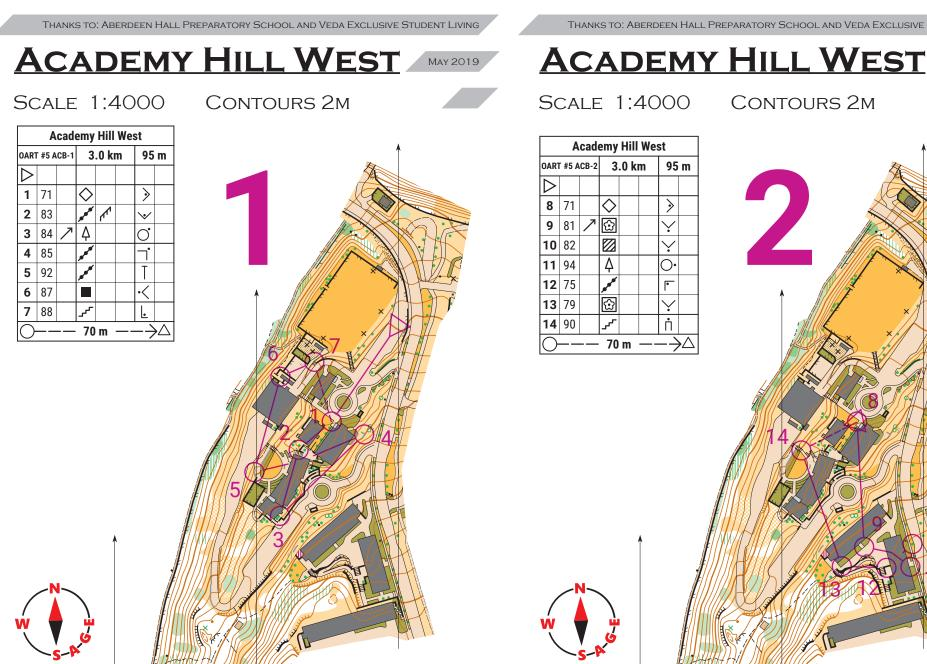
 $\checkmark$ 

O.

۰

'n

MAPPING: DAVID BAKKER (2019)



Okanagan Adventure

Running lournament

Okanagan Adventure Running lournament

May 2019

CONTAINS INFORMATION LICENSED UNDER THE OPEN GOVERNMENT LICENCE - CITY OF KELOWNA

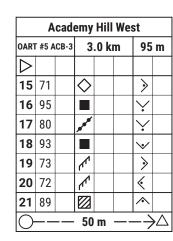
MAPPING: DAVID BAKKER (2019)

THANKS TO: ABERDEEN HALL PREPARATORY SCHOOL AND VEDA EXCLUSIVE STUDENT LIVING




Scale 1:4000

CONTOURS 2M







MAPPING: DAVID BAKKER (2019)

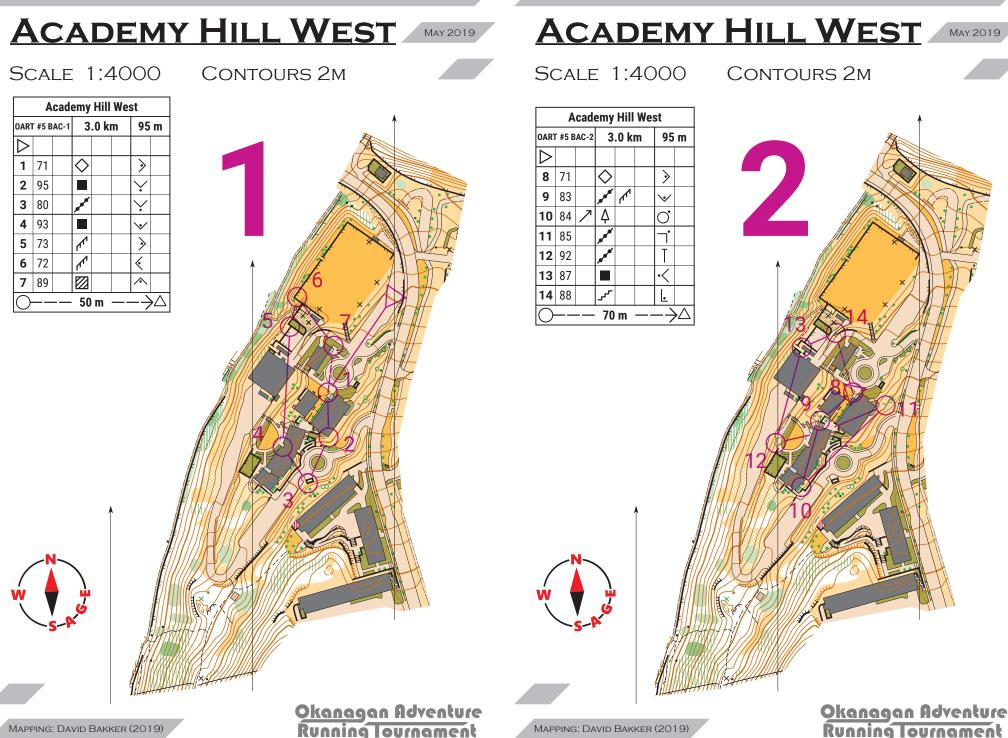
Okanagan Adventure Running Tournament

Mapping: David Bakker (2019)

Okanagan Adventure Running Tournament

THANKS TO: ABERDEEN HALL PREPARATORY SCHOOL AND VEDA EXCLUSIVE STUDENT LIVING

May 2019



CONTAINS INFORMATION LICENSED UNDER THE OPEN GOVERNMENT LICENCE - CITY OF KELOWNA

THANKS TO: ABERDEEN HALL PREPARATORY SCHOOL AND VEDA EXCLUSIVE STUDENT LIVING

**CONTOURS 2M** 

**ACADEMY HILL WEST** 



Scale 1:4000

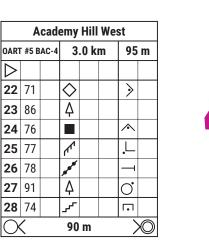
CONTOURS 2M

	Α	cad	emy	Hill	We	st			
OART	OART #5 BAC-3			3.0 km			95 m		
$\triangleright$									
15	71		$\Diamond$			>			
16	81	7	ⓒ			$\mathbf{\mathbf{\dot{v}}}$			
17	82					$\mathbf{\mathbf{\dot{v}}}$			
18	94		4			O.			
19	75		***			•			
20	79		ⓒ			$\mathbf{\mathbf{\dot{v}}}$			
21	90		~			ņ			
$\overline{\bigcirc}$			70	m		$\rightarrow$	λ		

MAPPING: DAVID BAKKER (2019)



Okanagan Adventure Running Tournament



SCALE 1:4000

May 2019

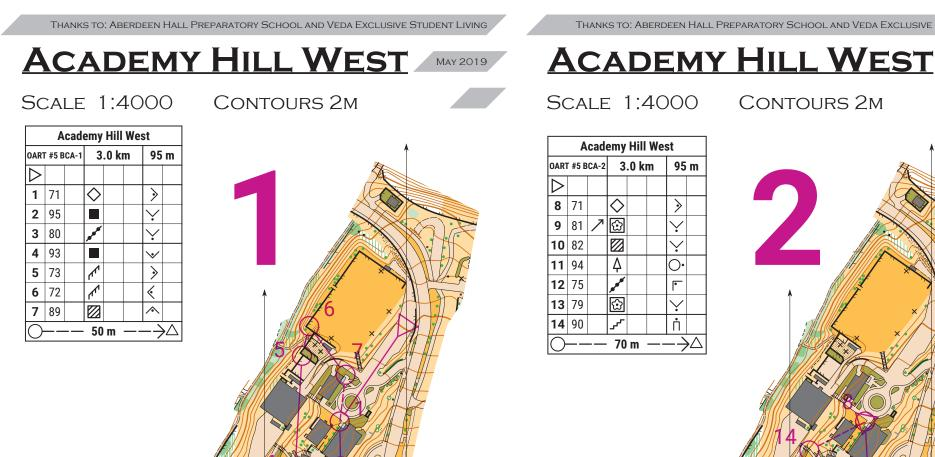
MAPPING: DAVID BAKKER (2019)

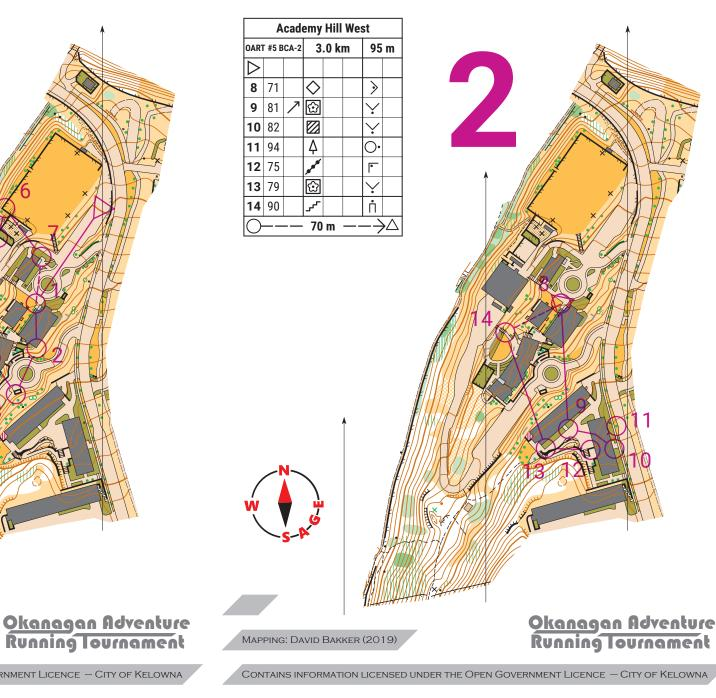
Okanagan Adventure Running Tournament

CONTAINS INFORMATION LICENSED UNDER THE OPEN GOVERNMENT LICENCE - CITY OF KELOWNA

**CONTOURS 2M** 

May 2019





CONTAINS INFORMATION LICENSED UNDER THE OPEN GOVERNMENT LICENCE - CITY OF KELOWNA

MAPPING: DAVID BAKKER (2019)

THANKS TO: ABERDEEN HALL PREPARATORY SCHOOL AND VEDA EXCLUSIVE STUDENT LIVING

May 2019

**ACADEMY HILL WEST** 



**15** 71

16 83

**17** 84

**18** 85

19 92

**20** 87

21 88

 $\diamond$ 

4

~

70 m

MAPPING: DAVID BAKKER (2019)

1

>

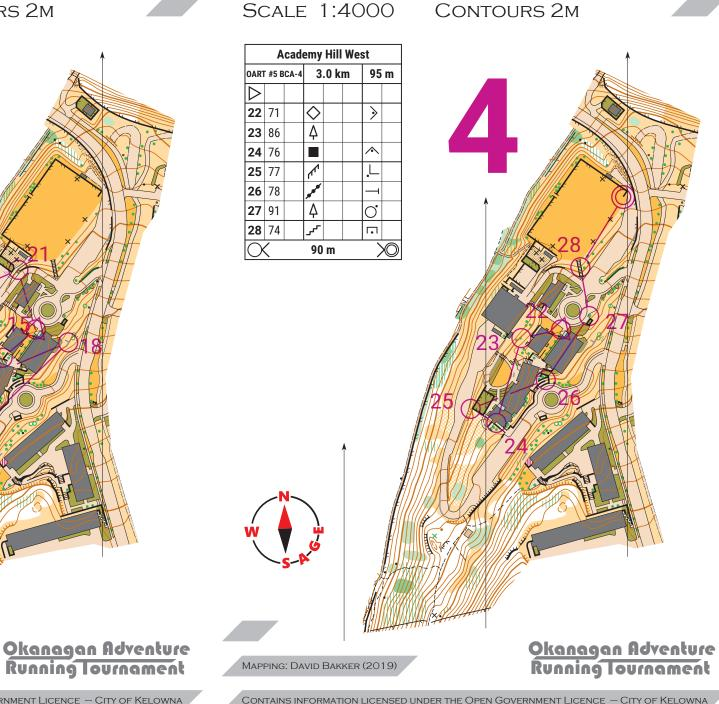
 $\checkmark$ 

Ċ.

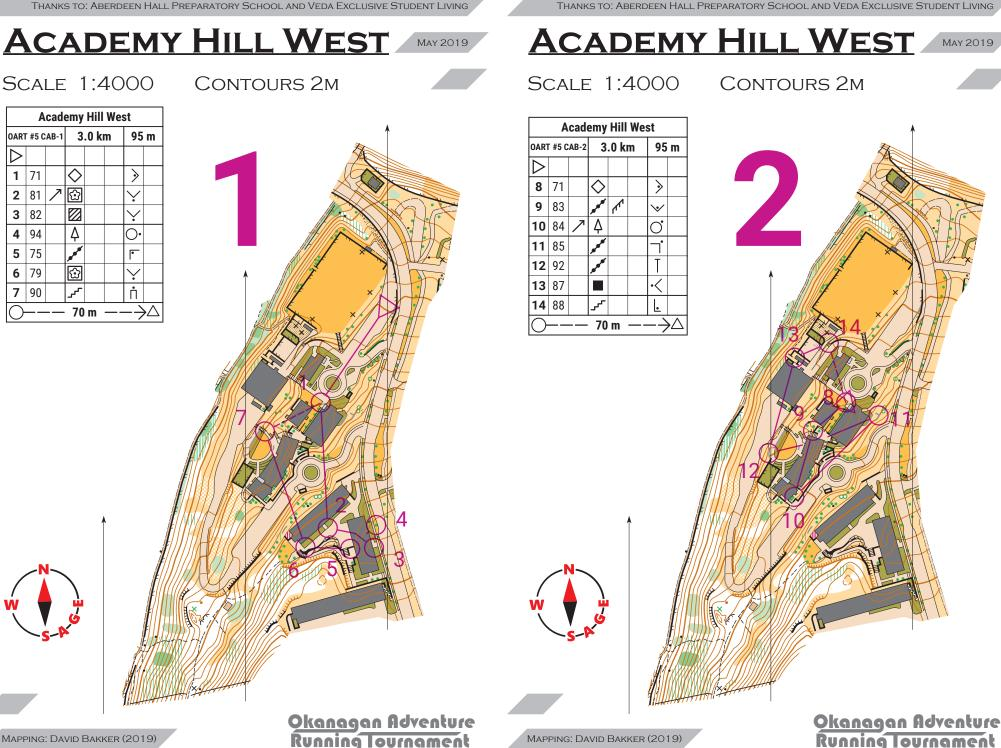
~

ŀ

 $\rightarrow \triangle$ 



May 2019

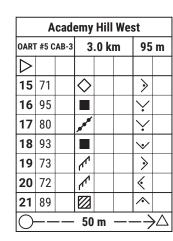


THANKS TO: ABERDEEN HALL PREPARATORY SCHOOL AND VEDA EXCLUSIVE STUDENT LIVING



Scale 1:4000

CONTOURS 2M



MAPPING: DAVID BAKKER (2019)



Okanagan Adventure Running Tournament ACADEMY HILL WEST

Scale 1:4000

CONTOURS 2M

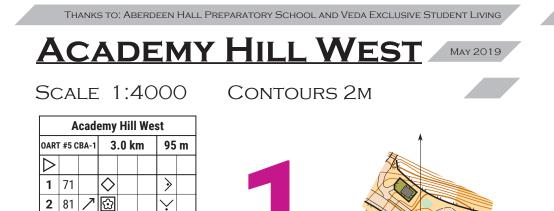
Academy Hill West									
OART	r #5 C	AB-4	3.0 km			95 m			
$\triangleright$									
22	71		$\Diamond$			>			
23	86		Ą						
24	76					^			
25	77		A			Ŀ			
26	78		<b>*</b> *			-			
27	91		Ą			O.			
28	74		ۍ.			L			
$\overline{\bigcirc}$	$\langle \rangle$		90	m			Ò		

May 2019

Mapping: David Bakker (2019)

Okanagan Adventure Running Tournament

CONTAINS INFORMATION LICENSED UNDER THE OPEN GOVERNMENT LICENCE - CITY OF KELOWNA



Д

ାଦ୍ର

~

70 m

MAPPING: DAVID BAKKER (2019)

 $\mathbf{\dot{\mathbf{v}}}$ 

O.

۰

'n

3 82

4 94

5 75

6

7

79

90

## ACADEMY HILL WEST MAY 2019

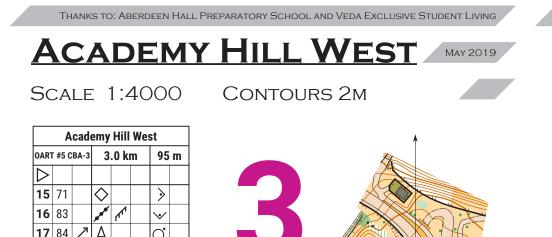
Scale 1:4000

CONTOURS 2M

	Α	cad	emy	Hill	We	st	
OART #5 CBA-2			3.0 km			95 m	
$\triangleright$							
8	71		$\Diamond$			>	
9	95					$\mathbf{\mathbf{\dot{\mathbf{Y}}}}$	
10	80		RRK			Ý	
11	93					$\checkmark$	
12	73		Ł			>	
13	72		A			Ś	
14	89					$\wedge$	
$\overline{\bigcirc}$			50	m			52

Mapping: David Bakker (2019)

Okanagan Adventure Running Tournament



**17** 84

**18** 85 **19** 92

**20** 87

21 88 4

~ 70 m

MAPPING: DAVID BAKKER (2019)

Ö

~

## **ACADEMY HILL WEST** May 2019

SCALE 1:4000

**CONTOURS 2M** 

	Academy Hill West									
OART	RT #5 CBA-4		3.0 km			95 m				
$\triangleright$										
22	71		$\Diamond$			>				
23	86		Ą							
24	76					∧				
25	77		~			Ŀ				
26	78		<b>xxx</b>			—				
27	91		Ą			O.				
28	74		~			L				
$\bigcirc$	$\overline{\langle}$		90	m		$\sim$	×O			

Okanagan Adventure MAPPING: DAVID BAKKER (2019)



CONTAINS INFORMATION LICENSED UNDER THE OPEN GOVERNMENT LICENCE - CITY OF KELOWNA

Running lournament